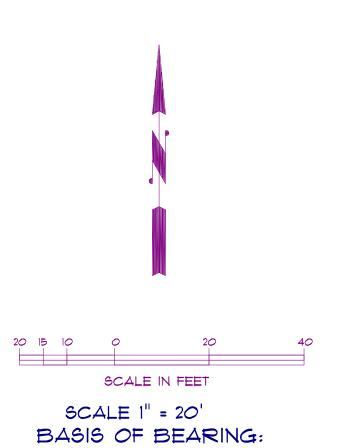
## EXHIBIT A



WASHINGTON STATE PLANE COORDINATE SYSTEM (NORTH ZONE, NAD 83/91)

×a0.83333,eml.15,qj;

YERTICAL DATUM: NAVD 88

CONTOUR INTERVAL = 2'

#### LEGAL DESCRIPTION:

PARCEL A OF GREG NEWITT SHORT PLAT MISP NO. 17-1-010, AS RECORDED UNDER RECORDING NUMBER 197703310851, RECORDS OF KING COUNTY, STATE OF WASHINGTON.

#### REFERENCES:

1. PARCEL A OF GREG NEWITT SHORT PLAT MISP NO. 17-1-010, AS RECORDED UNDER RECORDING NUMBER 191703310851, RECORDS OF KING COUNTY, STATE OF WASHINGTON.

2. MERCER FIRS IN VOLUME 19 OF PLATS, PAGE 10, UNDER FILE NUMBER 19660421601863. 3. PARKWOOD RIDGE IN VOLUME 16 OF PLATS, PAGE 81, UNDER FILE NUMBER 196410215804212.

#### NOTES:

1. LEGAL DESCRIPTION, EASEMENTS, COVENANTS, CONDITIONS AND RESTRICTIONS WERE PROVIDED BY CLIENT. IT SHOULD BE NOTED THAT IN PREPARING THIS SURVEY MAP, CHS ENGINEERS, LLC HAS NOT CONDUCTED AN INDEPENDENT TITLE SEARCH NOR IS CHS AWARE OF ANY TITLE ISSUES AFFECTING THE PROPERTY OTHER THAN THOSE SHOWN ON THIS MAP. CHS HAS WHOLLY RELIED ON THE ABOVE REFERENCED TITLE REPORT TO PREPARE THIS SURVEY AND THEREFORE QUALIFIES THE MAP'S ACCURACY AND COMPLETENESS TO THAT EXTENT.

2. BASIS OF BEARING: WASHINGTON STATE PLANE COORDINATE SYSTEM (NORTH ZONE, NAD 83/91) XAO.83333,sml.15,qj:3. VERTICAL DATUM: NAVD 88 DATUM.


4. UTILITIES OTHER THAN THOSE SHOWN MAY EXIST ON THE SITE, UNDERGROUND UTILITY LOCATIONS SHOWN HEREON ARE TAKEN FROM A COMPILATION OF PUBLIC RECORDS AND VISIBLE FIELD EVIDENCE. WE ASSUME NO LIABILITY FOR THE ACCURACY OF THE PUBLIC RECORDS. UNDERGROUND UTILITY LOCATIONS ARE ONLY APPROXIMATE, UNDERGROUND CONNECTIONS ARE SHOWN AS STRAIGHT LINES BETWEEN VISIBLE SURFACE LOCATIONS BUT MAY CONTAIN BENDS OR CURVES NOT SHOWN, FIELD VERIFICATION IS NECESSARY PRIOR TO OR DURING ANY CONSTRUCTION,

### SUMMERY:

ROOF AREA	2154 SF
HOUSE FOOTPRINT	1631 SF
DRIVEWAY	1560 SF
SITE DISTURBANCE	6926 SF



TREES TO REMAIN

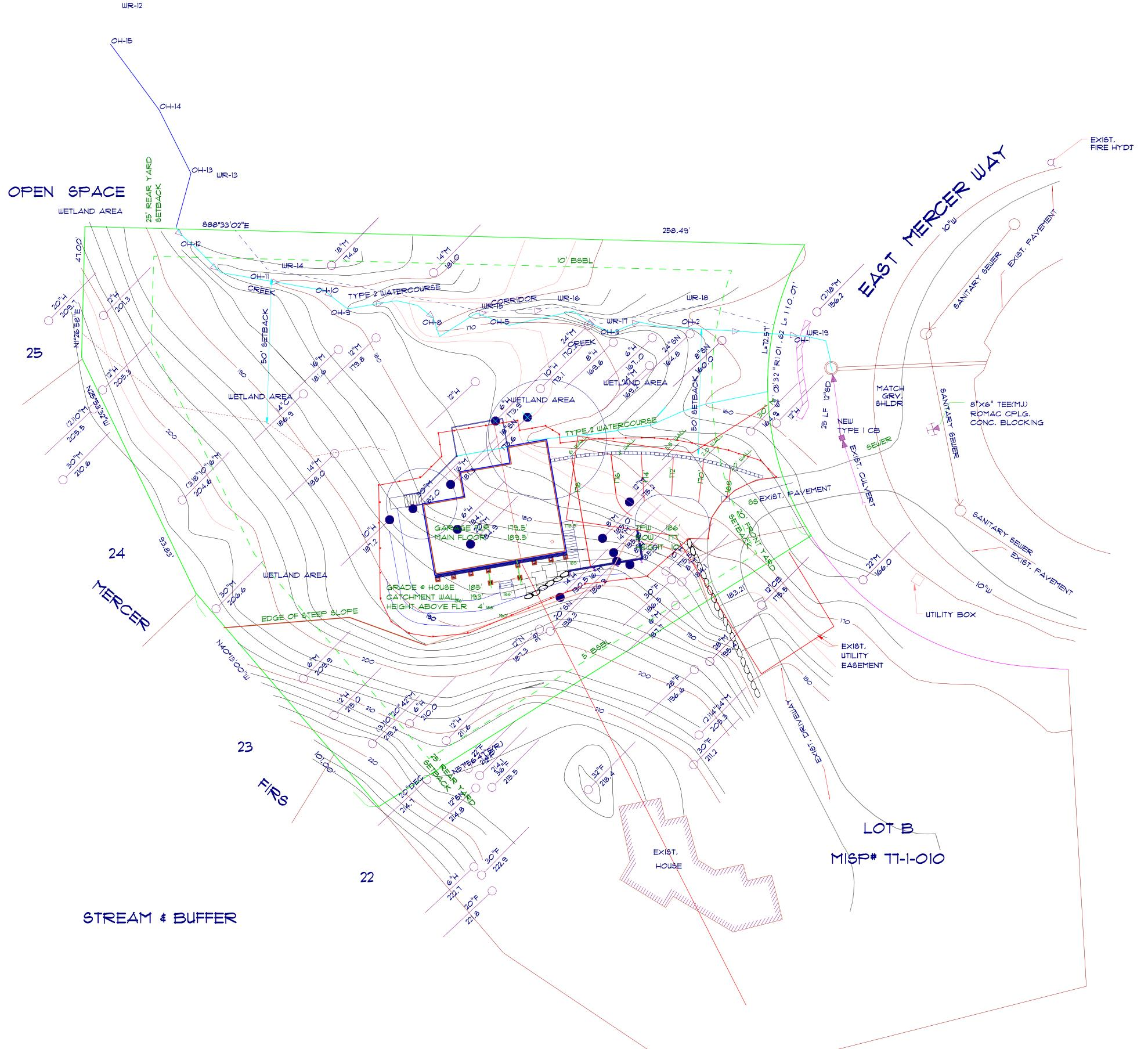


TREES TO BE REMOVED

13 TOTAL

----

SILTATION FENCE CLEARING LIMITS



AZ. 85395

HEALEY-JORGENSE ARCHITECTS

AII Trechouse, LILC 5637 East Mercer Way

TE 12-7-201

PROJECT NO.

14-074

SHEET NO.

PROJECT NO. 14-074

14'-512" LINE OF DECK ROOFLINE 27'-101/2" 4'-0" DRIVE GARAGE CRAWL SPACE STORAGE 1179 180 182 RETAINING WALL 188.5

33'-0"

GARAGE AREA 1155 SF

# AREAS:

FOUNDATION FOOTPRINT: PROJECED ROOF AREA: ENTRY DECK: ENTRY DECK: REAR DECK TOTAL: REAR DECK: ENTRY STAIRS: PATIOS: NEW DRIVEWAY:

1497 SF

312 SF

650 SF

3140 SF

68 SF PERVIOUS

750 SF PERVIOUS

12 SF NOT UNDER ROOF

200 SF NOT UNDER ROOF

42 SF NOT UNDER ROOF

1451 SF NOT UNDER ROOF

EXIST, DRIVEWAY:

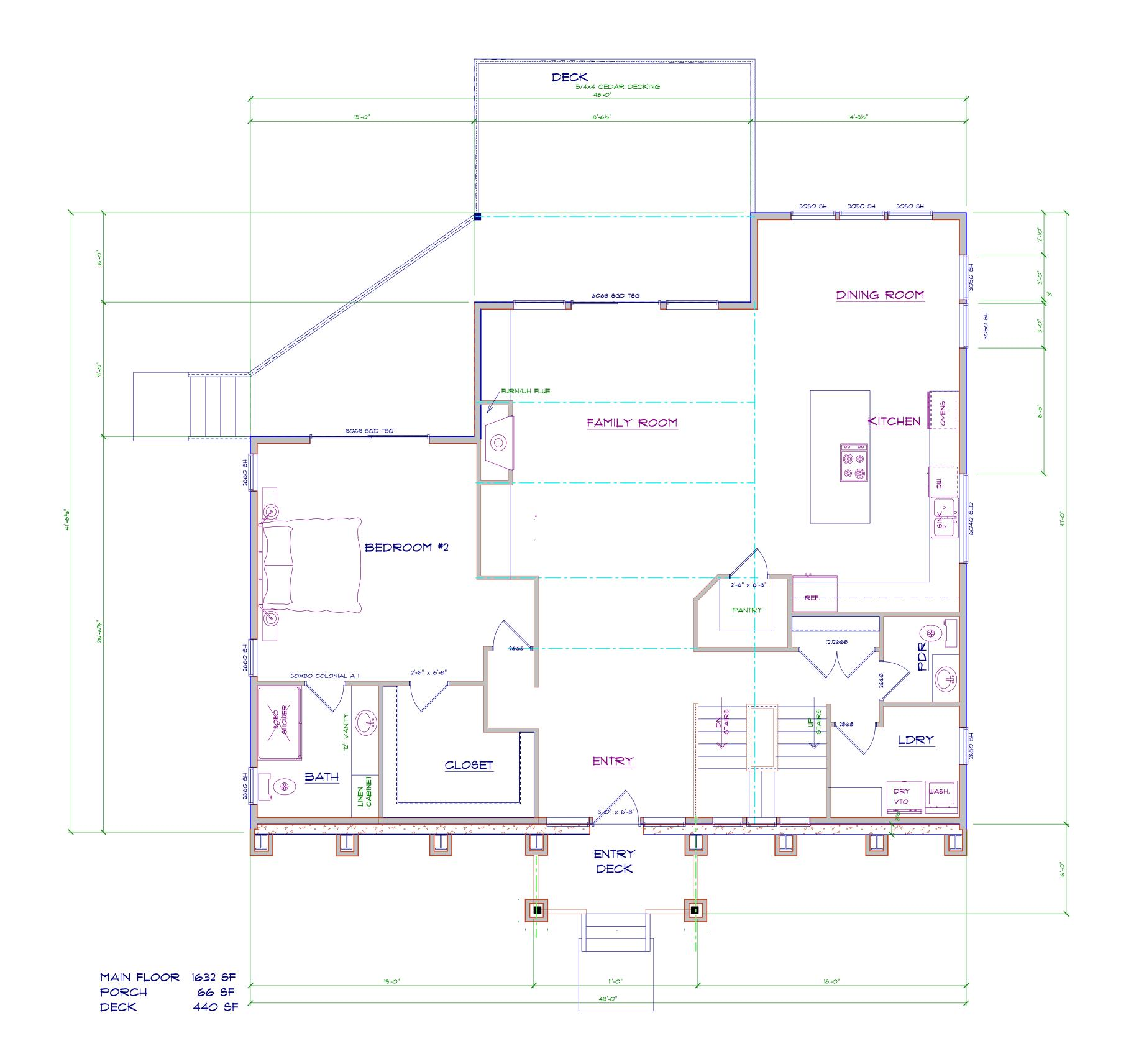
BASEMENT FLOOR STAIRS 134 SF GARAGE 837 SF TOTAL 971 SF

15'-0"

PROJECT NO.

14-074

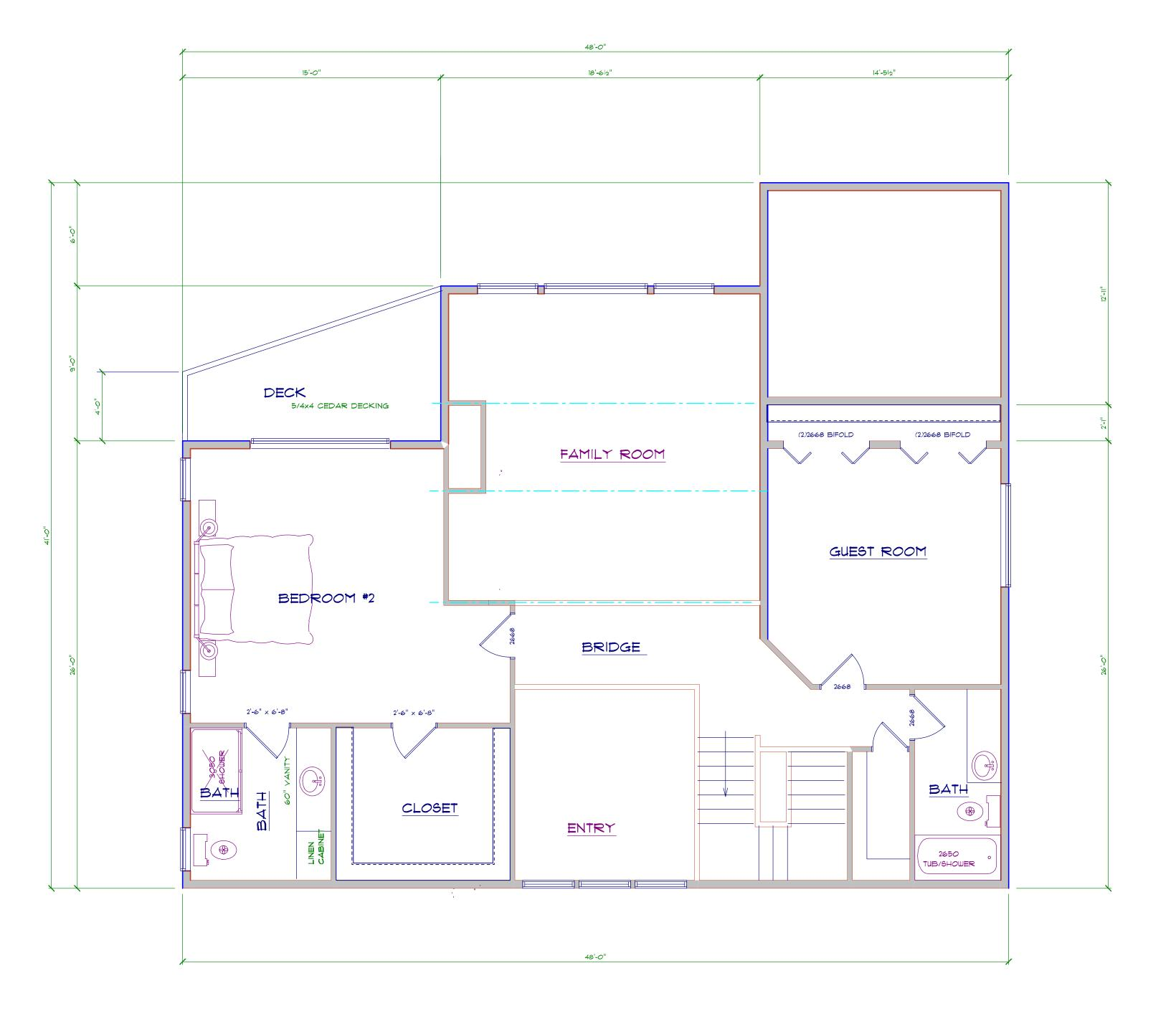
SHEET NO.



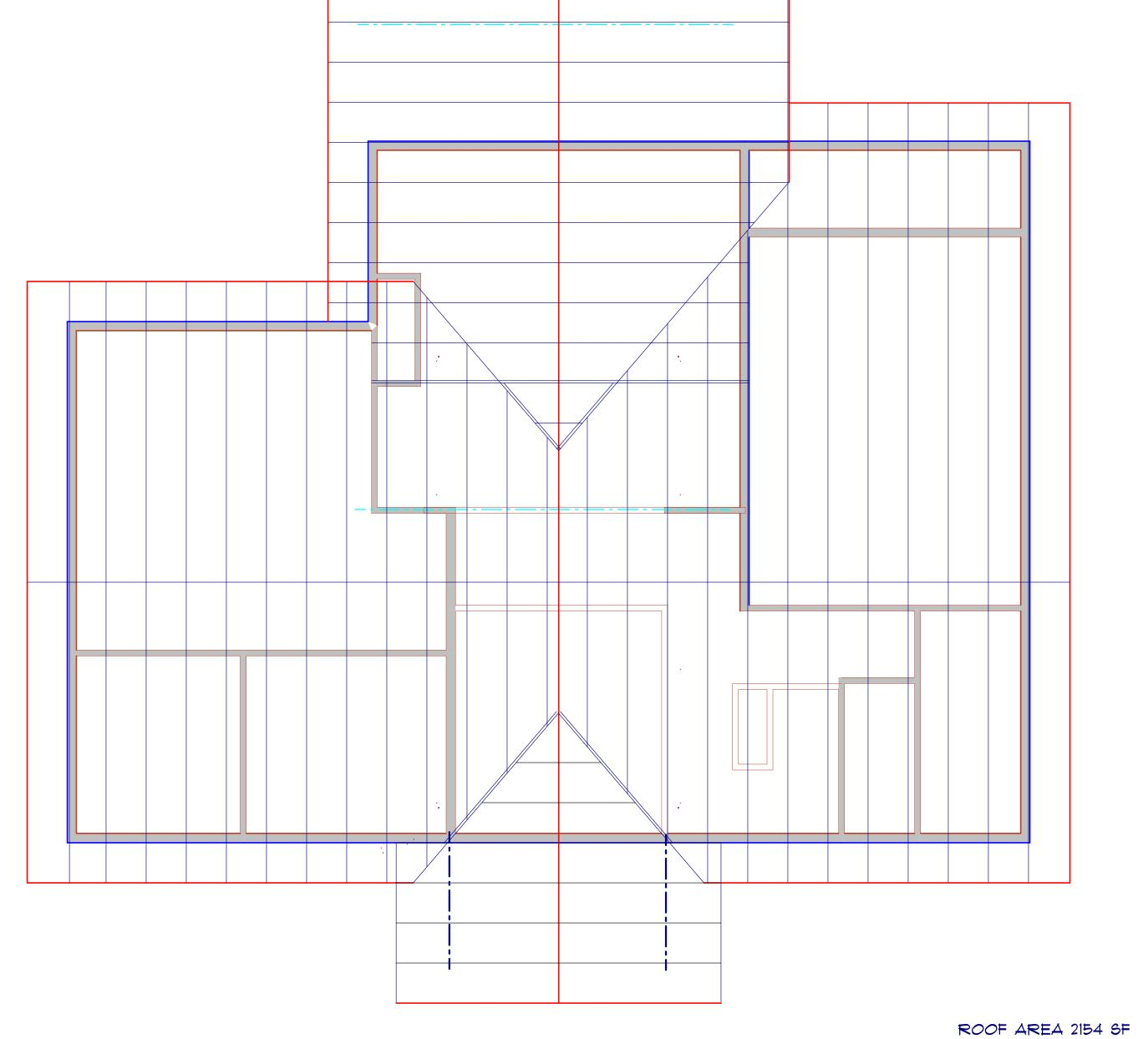
PROJECT NO.

14-074

SHEET NO.



UPPER FLOOR 926 SF





COPYRIGHT @ HEALEY-JORGENSEN ARCHITECTS, PLLC

HEALEY-JORGENSE
ARCHITECHI
2505 NORTH 135th DRIVE, GOODYEAR, AZ.

MERCER ISLAND, WA.

